

seatrac

enquiries@blueprintsubsea.com www.blueprintsubsea.com









# **Systems**



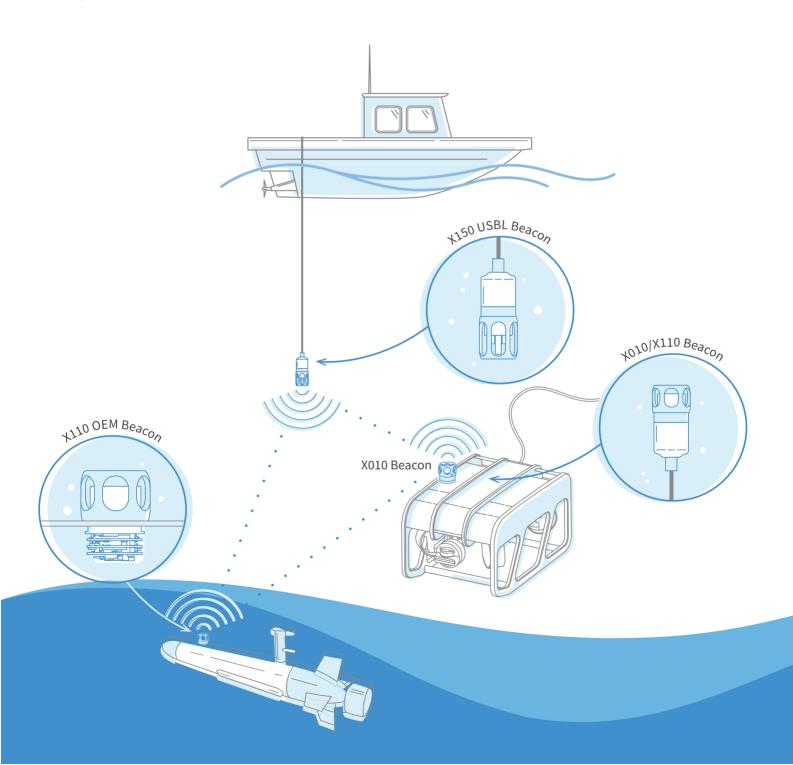
## Seatrac Lightweight (X150/X010)

High accuracy USBL system for positioning applications down to 300m. Designed for microand inspection-class ROVs, small and medium AUVs, and divers.



Seatrac Standard (X150/X110)

High accuracy USBL system for positioning applications down to 2000m. Designed for inspection- and work-class ROV, large AUV, and divers.



### **Features**

- High accuracy USBL positioning using internal Attitude Heading Reference System (AHRS)
- Real-time ROV, AUV and diver location and tracking
- Active Doppler Compensation allows robust tracking while on the move
- Compact and rugged beacon design for use on micro-, inspection- and work-class ROV platforms
- Reliable tracking of up to 14 in-water assets at any one time
- 1000m omnidirectional operating range
- Depth ratings of 300m and 2000m
- Simple, intuitive operator software
- Bidirectional data exchange facility
- OEM systems and software SDKs for integrators and developers

## Interface

SeaTrac PinPoint is an intuitive Windows software application that allows operators to display, log and playback positioning data.

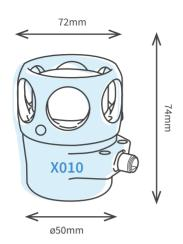


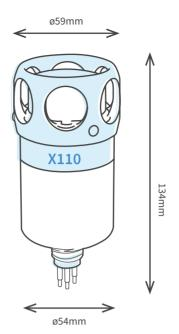


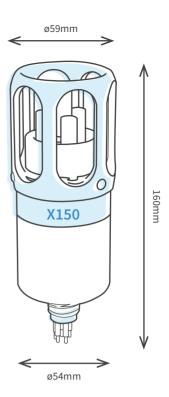
## SeaTrac PinPoint Software

- · Easy to interpret positioning data
- Zoom, rotate, pan, and measure functionality
- Log latitude and longitude, northings and eastings, and depth data
- Record geographic markers and waypoint
- Output to other NEMA compatible systems
- Supports a wide range of geodetic reference systems including WGS84









# **Specification**

### Mechanical

	SeaTrac X150	SeaTrac X110	SeaTrac X010
Length	132mm (exc con) 160mm (inc con)	106mm (exc con) 134mm (inc con)	74mm
Diameter	54mm body 59mm cage	54mm body 59mm cage	54mm body 59mm cage
Weight	720g (Air), 530g (Water)	690g (Air), 500g (Water)	300g (Air), 170g (Water)
Depth Rating Options	100/2000m	2000m	300m
Construction	316 Stainless Steel	316 Stainless Steel	Black Acetal
Temp' Range (Operating)	-5°c to +40°c	-5°c to +40°c	-5°c to +40°c

### **Electrical**

		SeaTrac X150	SeaTrac X110	SeaTrac X010
	Connector	Teledyne Impulse MCBH-5-MP (5-way)	Teledyne Impulse MCBH-5-MP (5-way)	Teledyne Impulse IE55-12 (4-way)
Cor	nmunications	Single RS-232	Single RS-232	Single RS-232
	Supply Voltage	9-28VDC	9-28VDC	9-28VDC
Co	Power onsumption	Approx 0.6W when idle, approx 6W when transmitting		
ı	ntegrated Sensors	Water Pressure & Temperature, 3-axis MARG, Supply Voltage		
,	Attitude & Heading	Internal 9-DOF AHRS with ±1° Yaw & ±0.2° Pitch & Roll std-deviation*	Internal 9-DOF AHRS with ±1° Yaw & ±0.2° Pitch & Roll std-deviation*	N/A

#### Acoustic

	SeaTrac X150	SeaTrac X110	SeaTrac X010
Ranging	Yes	Yes	Yes
Positioning (USBL)	Yes	No	No
Acoustic Range	1km radius horizontal, 1km vertical (hemispherical)		
Range Resolution	±0.1m (dependant on provided VOS accuracy)		
Angular Resolution	typ 2% of Acoustic Range * (~±1°)	N/A	N/A
Velocity-of- Sound Range	1300ms-1 to 1700ms-1 (can auto-compute from water temp & depth)		
Beacon Velocity	Active Doppler compensation, up to 15kts (28kph)		
Communications	Broadband spread spectrum encoding, 24-32kHz, 100 baud. Multi-tiered Acoustic Protocol Stack.		
Targets (Addressing)	15 unique beacon identifiers, broadcast to all capability. Allows up to 14 targets to be tracked from a single X150 USBL beacon.		

### **Applications**

Supported	SeaTrac PinPoint Soware	
Soware Platforms	SeaTrac Beacon Management Soware	
Developers/ Integrators	SDK, including ASCII based serial interface with Application level and Acoustic Protocol Stack level commands for third party integration.	

\*Indicates value obtained from in-field testing with a data set of 1200 fixes from 22 positions, taken in enclosed area of water 380m x 160m x 10m.

Please note that all functions & specifications may be subject to change in line with our policy of continual product development.

DA-140-P00233-07



Blueprint Subsea









